1800 -1804 136th Place NE, Bellevue, WA 98005





OFFERING SUMMARY

Available RSF: 207 – 2,830 RSF

Lease Rate: \$24.00 - \$28.00 RSF/yr.(NNN)

Building Size: 28,075 SF

PROPERTY OVERVIEW

A mixed-use property, 136th Office Park is well-located within walking distance of the retailers within the Bel-Red corridor. The future Bel-Red/130th Station (targeted completion 2023) will be located within walking distance of the property, allowing tenants expanded transportation options.

PROPERTY HIGHLIGHTS

- · Located just off NE 20th Street
- Flexible lease terms available
- · Walking distance to retail amenities in the Bel-Red corridor
- * Located near the new East Link Light Rail Station and ten blocks from the new Spring District
- · Floor plans shown may have been altered since initial buildout



1800 -1804 136th Place NE, Bellevue, WA 98005





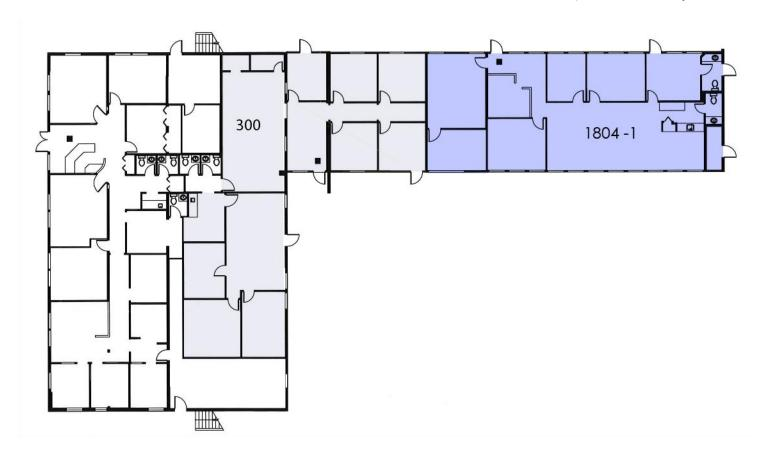
1800 -1804 136th Place NE, Bellevue, WA 98005

LEASETYPE | NNN

TOTAL SPACE | 5,041-RSF

LEASE TERM | Negotiable

LEASE RATE | \$24.00 - \$28.00RSF/yr.



SUITE	AVAILABLE ON	SIZE (SF)	LEASE TYPE	DESCRIPTION
1804 Suite 300	October 1, 2020	2,830 RSF	NNN	1st Floor
1804 Suite 1	September 1, 2020	2,211 RSF	NNN	1st Floor

1800 136th Place NE, Bellevue, WA 98005

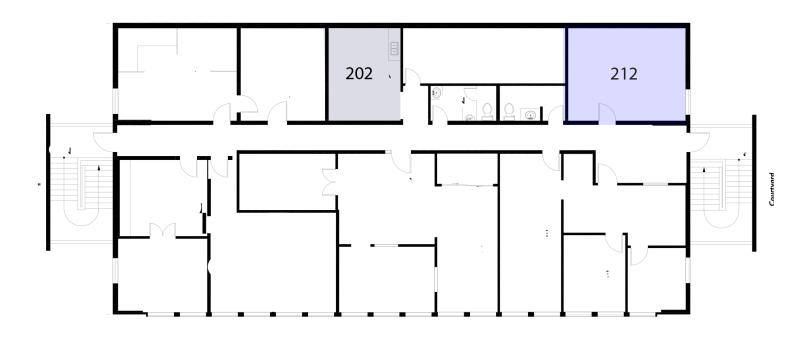


LEASETYPE | GROSS

TOTAL SPACE | 207 - 360 RSF

LEASE TERM | Negotiable

LEASE RATE | \$24.00 - \$28.00 RSF/yr.



SUITE	AVAILABLE ON	SIZE (SF)	LEASE TYPE	DESCRIPTION
1800 Suite 202	Available Now	207 RSF	GROSS	2nd Floor
1800 Suite 212	Available Now	360 RSF	GROSS	2nd Floor

1802 136th Place NE, Bellevue, WA 98005

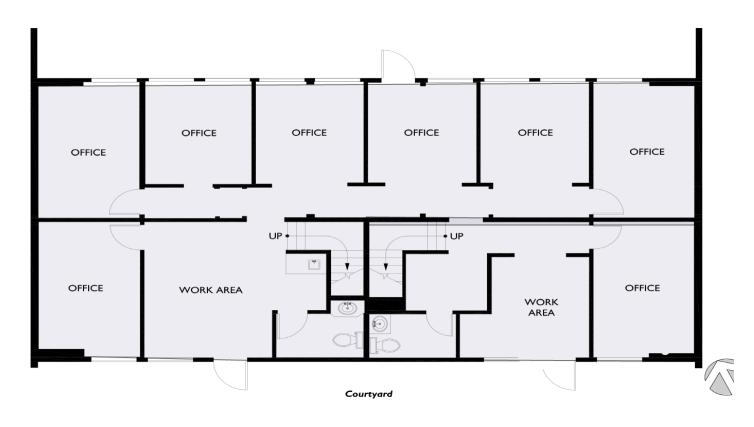


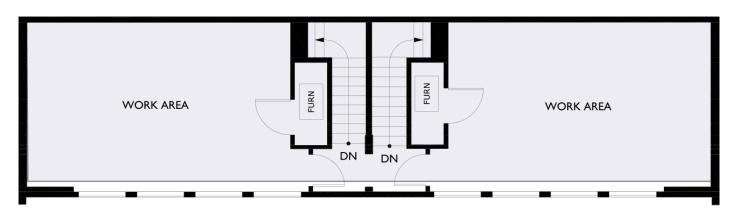
LEASETYPE | NNN

TOTAL SPACE | 2,700 RSF

LEASE TERM | Negotiable

LEASE RATE | \$24.00 - \$28.00 RSF/yr.

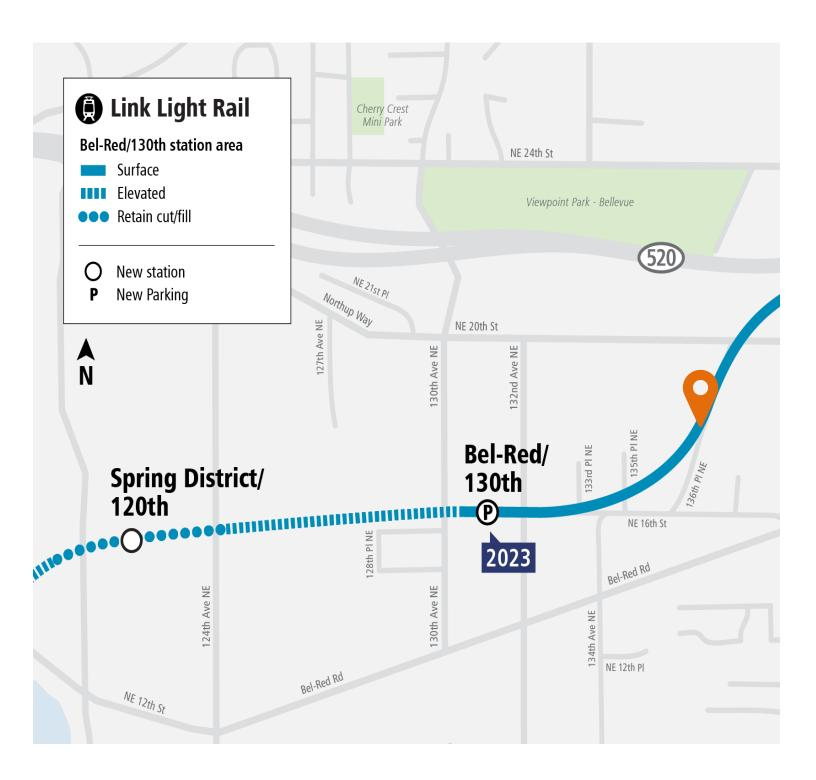




SUITE	AVAILABLE ON	SIZE (SF)	LEASE TYPE	DESCRIPTION
1802 Suite 100	Available Now	2,700 RSF	NNN	1st / 2nd Floor

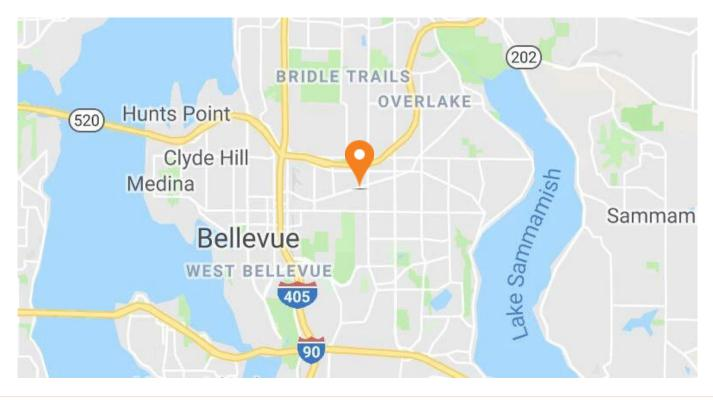




















POPULATION	1 MILE	3 MILES	5 MILES
Total population	13,521	136,306	278,279
Median age	36.50	35.9	37.7
2024 Population:	14,652	147,774	302,388
Pop Growth 2019-2024:	8.36%	8.41%	8.66%
HOUSEHOLDS & INCOME	1 MILE	3 MILES	5 MILES
HOUSEHOLDS & INCOME Total households	1 MILE 5,443	3 MILES 57,812	5 MILES 116,533
Total households	5,443	57,812	116,533

^{*} Demographic data derived from Costar