



DANVILLE SQUARE







9 Railroad Avenue | Danville, CA 94526



2099 Mt. Diablo Blvd, Suite 206 Walnut Creek, CA 94596

Adria Giacomelli

Danville Square



Danville Square is ideally located in downtown Danville on Railroad Ave at Love Lane and Linda Mesa Avenue. Danville Square backs up to the Iron Horse Trail and is adjacent to San Ramon Valley High school and its approximate 2,800 students. SRVH is open campus to seniors, and home to many of the students who patron the center daily. Anchored by Trader Joe's, Chipotle and Starbuck's, Danville Square is a proven center with an ideal tenant mix catering to the affluent community of Danville and beyond.









DANVILLE SQUARE

SUMMARY

Danville Square in Danville, CA

9 Railroad Avenue, Danville, CA 94526 Address:

County: Contra Costa County

Cross Streets: W Linda Mesa Avenue & Love Lane

Available: Suite 9

Size: +1,716 SF

27'2.5" Frontage by 64'10" Depth Approximately **Dimensions:**

Zoning: District 4 - Downtown Business District

Rents: \$54 PSF Annually

NNN: \$11.16 NNN PSF Annually (2019 Estimate)

HIGHLIGHTS

- +1,716 SF Available
- · Welcoming iLoveKickboxing
- Seeking Pharmacy, Pet Supplies, Cyclery, or Financial
- Proven Center Anchored by Trader Joe's and USPO
- Located in the Heart of Downtown Danville
- Daily Parking Attendant and Security Cameras
- High Profile and Complimentary Tenant Mix
- Strong Demos and traffic counts of 15,000 Cars Per Day
- Average HH Incomes of \$190,000 within a 3-mile Radius
- www.danvillesquare.com

9 Railroad Avenue | Danville, CA 94526

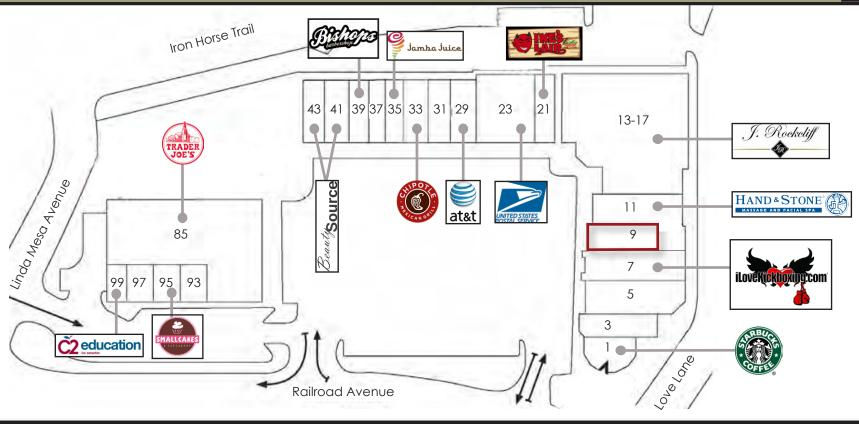


2099 Mt. Diablo Blvd, Suite 206 Walnut Creek, CA 94596

Adria Giacomelli SENIOR VICE PRESIDENT 925.997.2307 adria@Lockehouse.com License #01498795

Danville Square Site Plan





Suite #	Tenant	SF	Suite #	Tenant	SF	Suite #	Tenant	SF
1	Starbucks	1,513	21	Ike's Lair Sandwiches	1,395	39	Bishop's	1,210
3	Rakeshaw Bookstore	1,989	23	US Post Office	3,547	41-43	The Beauty Source	2,420
5	HK Animal Hospital	2,529	29	AT&T	1,210	85	Trader Joe's	11,160
7	iLoveKickboxing	2,600	31	Image Design Framing	1,210	93	Danville Clock	720
9	AVAILABLE	1,716	33	Chipotle	1,694	95	Smallcakes Cupcakery	720
11	Hand and Stone	2,330	35	Jamba Juice	1,210	97	Eye Q Optometric Design	688
13, 15, 17	J. Rockcliff Realtors	13,001	37	Kanpai Poke	1,210	99	C2 Education	1,680

9 Railroad Avenue | Danville, CA 94526



Adria Giacomelli SENIOR VICE PRESIDENT 925.997.2307

adria@Lockehouse.com License #01498795

Danville Square Available Space



Address: 9 Railroad Avenue, Danville, CA 94526

County: Contra Costa County

Cross Streets: W Linda Mesa Avenue & Love Lane

Available: Suite 9

<u>+</u>1,716 SF Available:

Dimensions: 27'2.5" Frontage by 64'10" Depth Approximately

Zoning: DBD 4

Commercial uses serving neighborhood Seeking:

Formerly Bank of America Admin Office

Double Door Entry and No Rear Access

Downtown Business District 4 - Flexible Zoning







9 Railroad Avenue | Danville, CA 94526

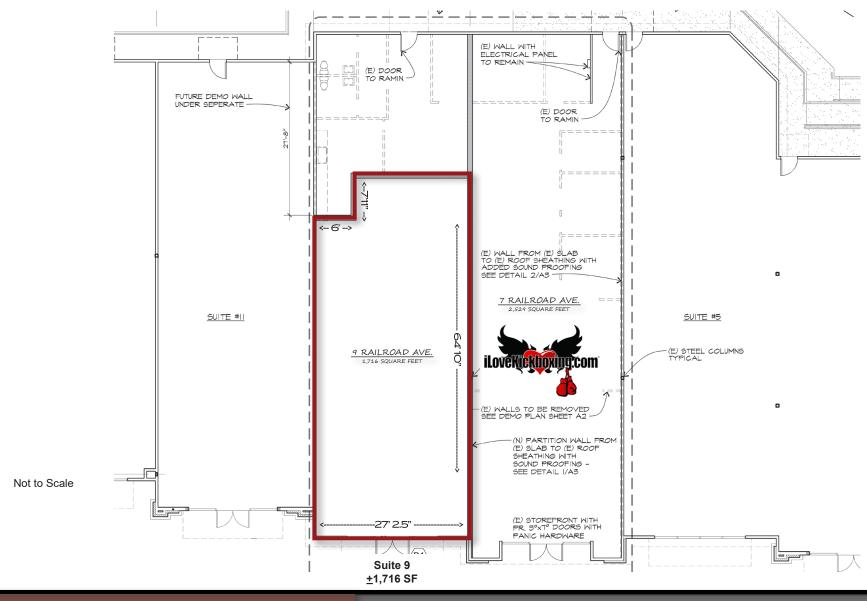


2099 Mt. Diablo Blvd, Suite 206 Walnut Creek, CA 94596

Adria Giacomelli

Danville Square Space Plan





9 Railroad Avenue | Danville, CA 94526



Danville Square Close-Up Market Aerial





9 Railroad Avenue | Danville, CA 94526



2099 Mt. Diablo Blvd, Suite 206 Walnut Creek, CA 94596

Adria Giacomelli

Danville Square Market Aerial





9 Railroad Avenue | Danville, CA 94526



2099 Mt. Diablo Blvd, Suite 206

Adria Giacomelli

Danville Square Location



The Town of Danville is located in the "Heart of the San Ramon Valley" in Contra Costa County. According to Businessweek, Danville is the 41st most expensive zip code in the United States, one of California's top 25 wealthiest cities as well as the 10th Safest, one of the wealthiest suburbs of Oakland and San Francisco and ranked number one in the nation in a recent forecast done by Pinpoint Demographics for the highest per capita spending on clothing. Danville's historic downtown features the perfect blend of upscale amenities and small town charm thanks to plentiful shops, art galleries, cafes, and restaurants that draw people from throughout the area. The immediate trade area includes over 100,000 residents with an average net worth of \$1,200,000.





ESTIMATED POPULATION

3 MILES 5 MILES 1 MILE 98,583 8,569 42,954



AVERAGE HOUSEHOLD INCOME

1 MILE 3 MILES 5 MILES

\$262,827 \$268,991 \$224,773



DAYTIME EMPLOYEES

1 MILE 3 MILES 5 MILES 9,306 15.233 44,650



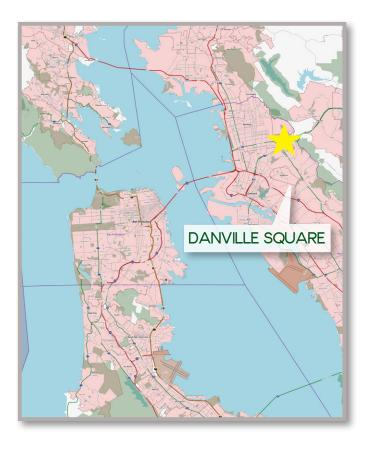
TOTAL HOUSEHOLD EXPENDITURE

1 MILE 3 MILES

\$12,783 \$12,950

\$11,050

5 MILES



9 Railroad Avenue | Danville, CA 94526



2099 Mt. Diablo Blvd, Suite 206 Walnut Creek, CA 94596

Adria Giacomelli SENIOR VICE PRESIDENT

925.997.2307 adria@Lockehouse.com License #01498795

Danville Fun Facts



Danville, California

#1 Ranking in the US for Highest Spending on Clothing Per Capita, by Pinpoint Demographics (Danville #1, Los Gatos #2, Los Altos \$3, Saratoga #6, Santa Clara #8)

Restaurant Spending is \$1,200 per month included in a total monthly retail spending of \$4,615 within a 3-mile radius per Applied Demographic Solutions

Top 25 Wealthiest Cities in California and One of the Wealthiest Suburbs of Oakland and San Francisco, by Pinpoint Demographics

Top 11 Places to Live and Launch in the United States (Danville #69), per CNN Money

Top 100 Richest Zip Codes in US (Danville #41 and Alamo #50), per Little Rock date for Businessweek.com

Top 50 Safest Cities in California (Danville #9 and San Ramon #10), per The SafeWise Report

Net worth is \$1,628,000 and Disposable HH Income of \$132,988 within 1 mile per Esri Business Analyst



9 Railroad Avenue | Danville, CA 94526

